

- **Submarine Route HVDC**
- Terrestrial Route HVDC
- **Terrestrial Route HVAC**
- **Luyster Creek**
- **Converter Station**
- **Astoria Substation**



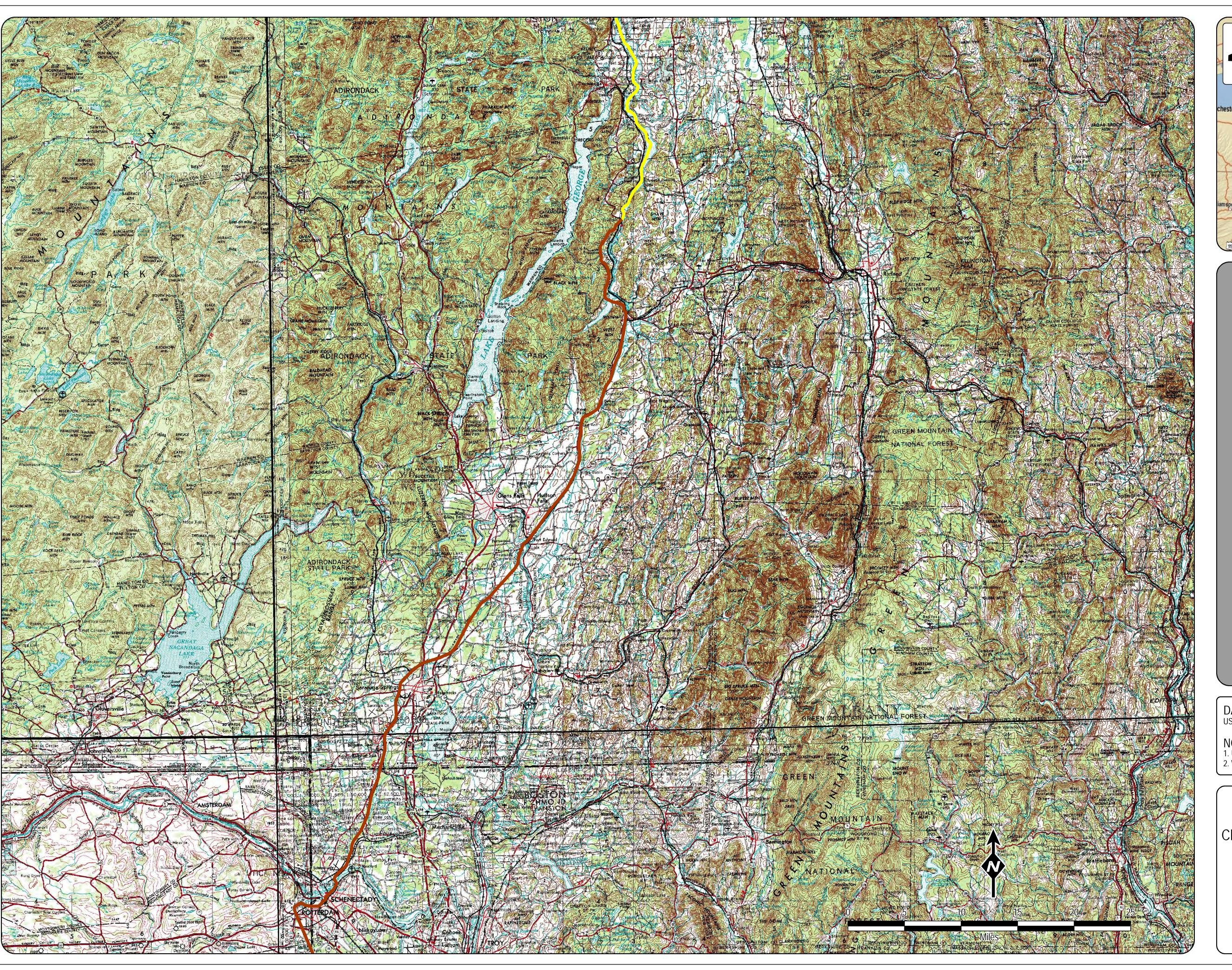
Champlain Hudson Power Express Project

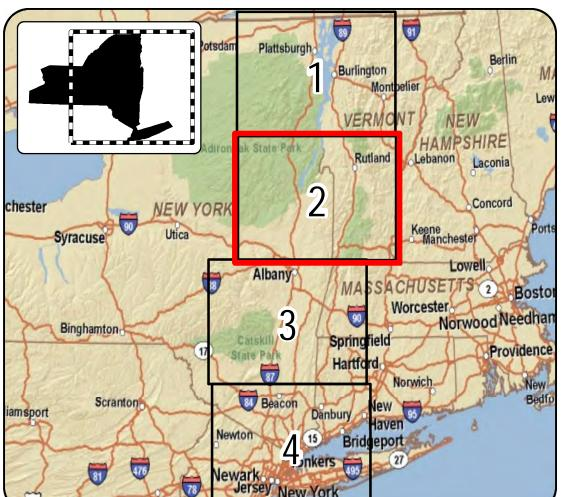
Champlain Hudson Power Express Inc.

Location of Facilities USGS 1:250,000 Scale

Page 1 of 4

Prepared by: HOR | QTA & CTRC 2/17/2012





- **Submarine Route HVDC**
- Terrestrial Route HVDC
- **Terrestrial Route HVAC**
- Luyster Creek
 Converter Station
- **Astoria Substation**

DATA SOURCES: USGS, ESRI, TDI, TRC

NOTES:
1. USGS 1:250,000 scale Topographic Maps
2. Width of Cable Route lines are not drawn to scale.



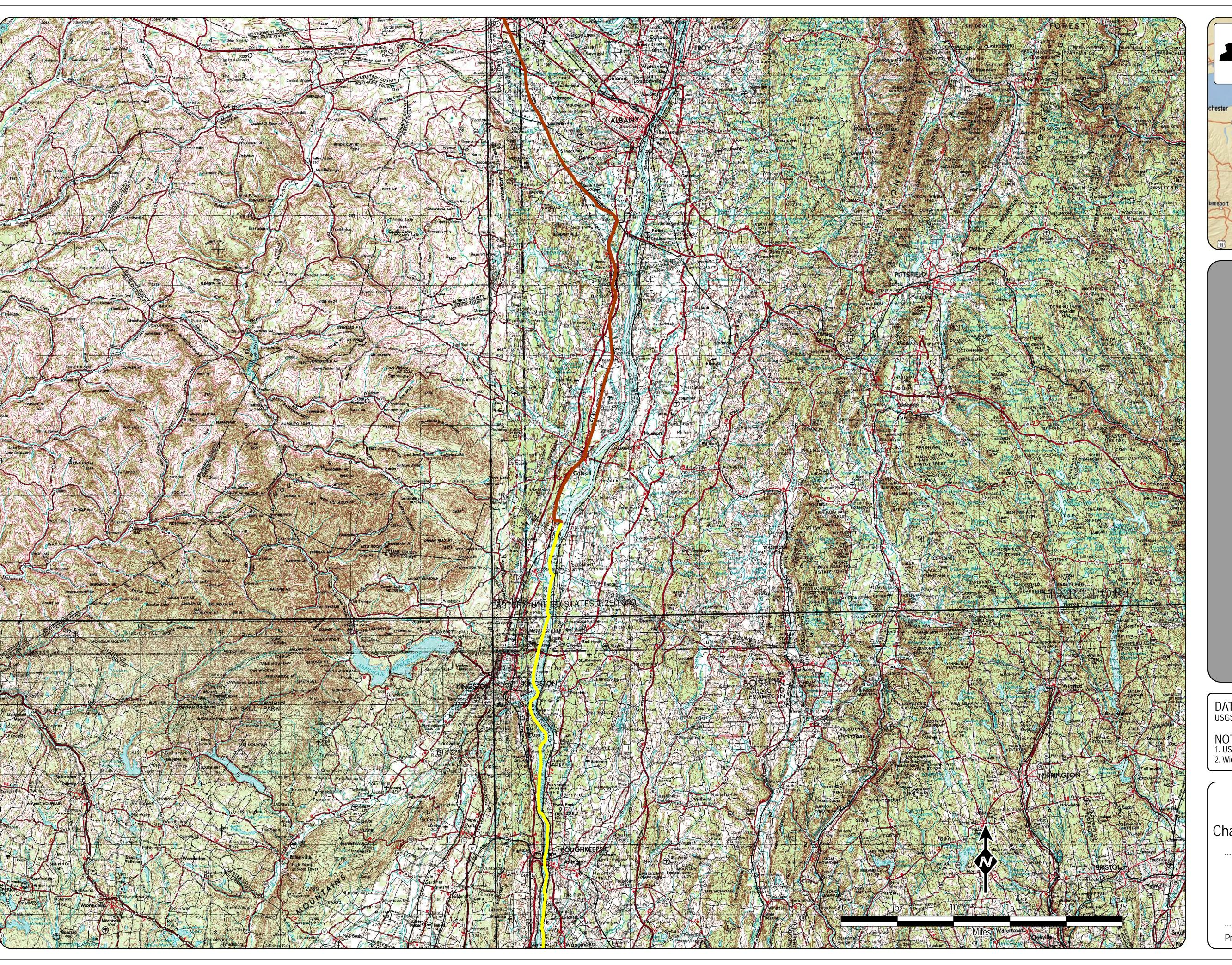
Champlain Hudson Power Express Project

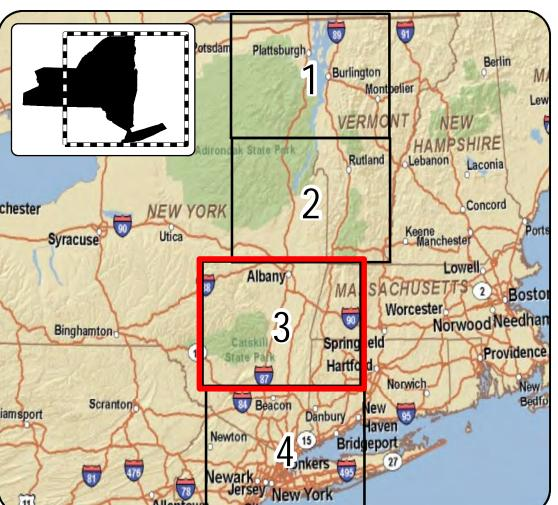
Champlain Hudson Power Express Inc.

Location of Facilities USGS 1:250,000 Scale

Page 2 of 4

Prepared by: HTA & CTRC 2/17/2012





- **Submarine Route HVDC**
- Terrestrial Route HVDC
- **Terrestrial Route HVAC**
 - Luyster Creek Converter Station
- **Astoria Substation**

DATA SOURCES: USGS, ESRI, TDI, TRC

NOTES:
1. USGS 1:250,000 scale Topographic Maps
2. Width of Cable Route lines are not drawn to scale.



Transmission Pevelopers Inc.

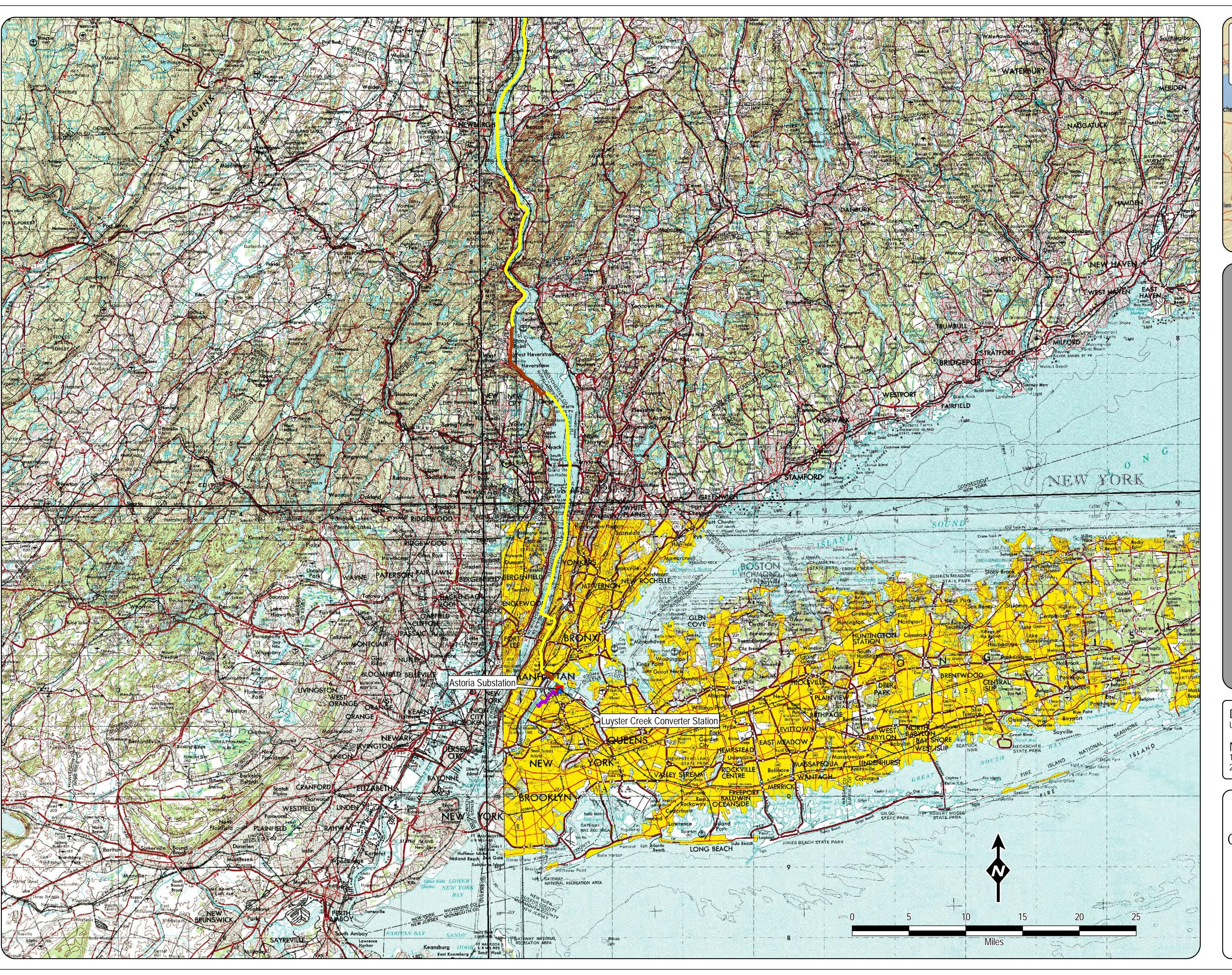
Champlain Hudson Power Express Project

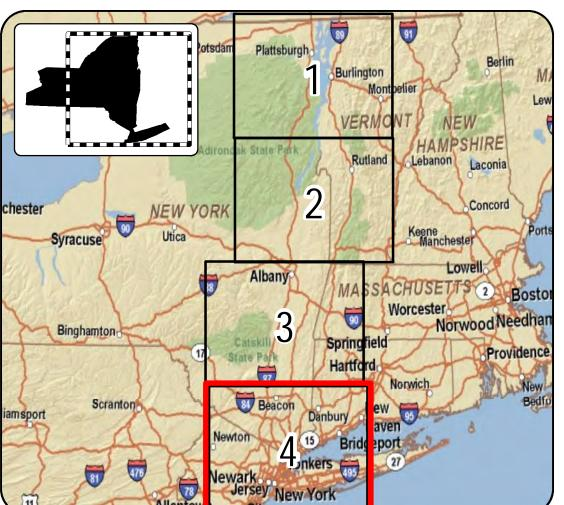
Champlain Hudson Power Express Inc.

Location of Facilities USGS 1:250,000 Scale

Page 3 of 4

Prepared by: HOR | QTA & CTRC 2/17/2012





- **Submarine Route HVDC**
- **Terrestrial Route HVDC**
- **Terrestrial Route HVAC**
 - **Luyster Creek**
- **Converter Station**
- **Astoria Substation**

DATA SOURCES: USGS, ESRI, TDI, TRC

NOTES:
1. USGS 1:250,000 scale Topographic Maps
2. Width of Cable Route lines are not drawn to scale.



Transmission

Champlain Hudson Power Express Project

Champlain Hudson Power Express Inc.

Location of Facilities USGS 1:250,000 Scale

Page 4 of 4

Prepared by: HOR | QTA & CTRC 2/17/2012